### Einführung in die Erweiterte Realität

- 8. System Architectures for AR -

Gudrun Klinker Dec 9, 2003

### Augmented reality

#### **Immersivity**

- tracker sensor input -
- near real-time performance -
- many communication types -

### Context-aware computing

#### Adaptivity

- sensor input -
- reconfiguration -
- context refinement -
- automatic adaptation -
- user-directed adaptation -

### Mobile context-aware augmented reality

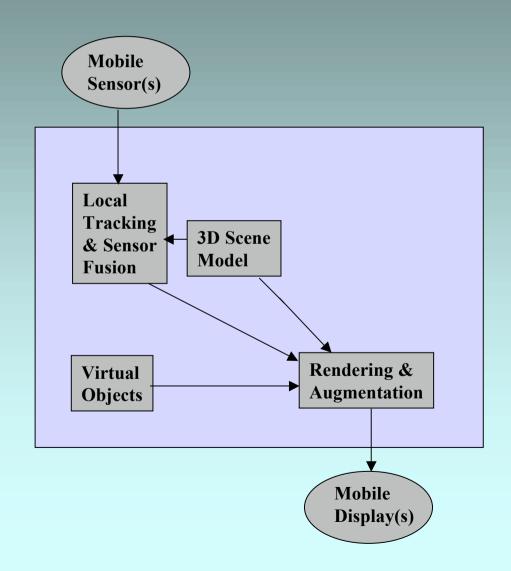
#### Distribution

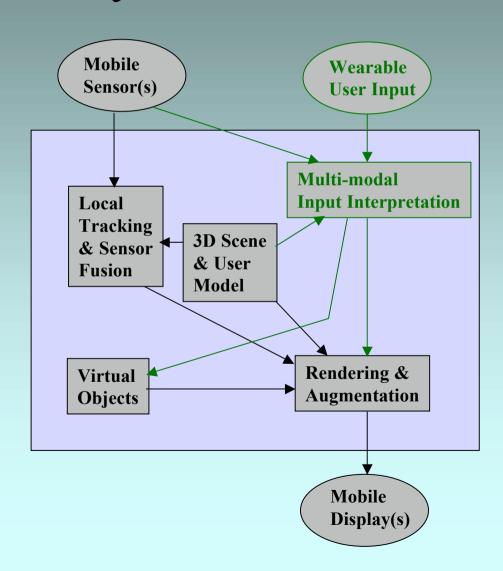
- combination of local and remote devices -
  - ad hoc system -
  - alternate devices -
  - interdependency-
  - integration of unknown components -
    - new applications -

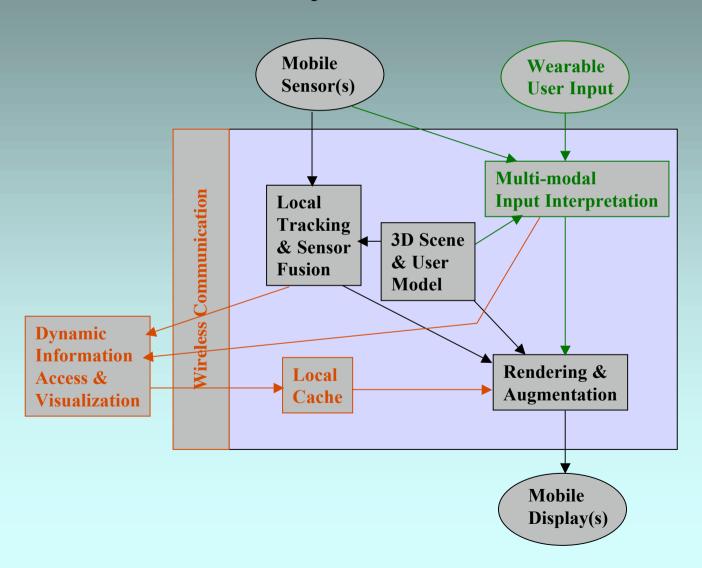
Ubiquitous computing

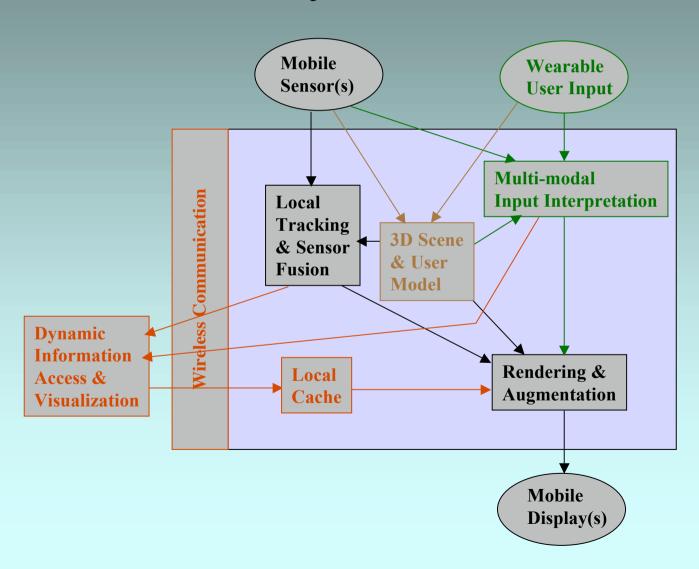
#### Overview

- Architecture for a Mobile AR System
- Architecture for Distributed Tracking
- DWARF







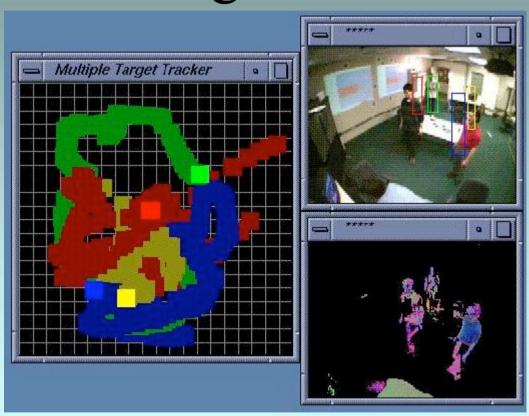


# Architecture for Distributed Tracking

### Hypothesis

- Dynamic scene analysis with a single mobile camera is very difficult:
  - user motion
  - mobile objects in the scene
- Simplifications in applications:
  - known stationary 3D features
  - stationary sensors/cameras in the environment
- \*\*AR-ready" intelligent environments

### Examples Intelligent Environments (MIT)





MIT Media Lab Kidsroom, ALIVE






## Example Virtualized<sup>TM</sup> Reality (CMU)











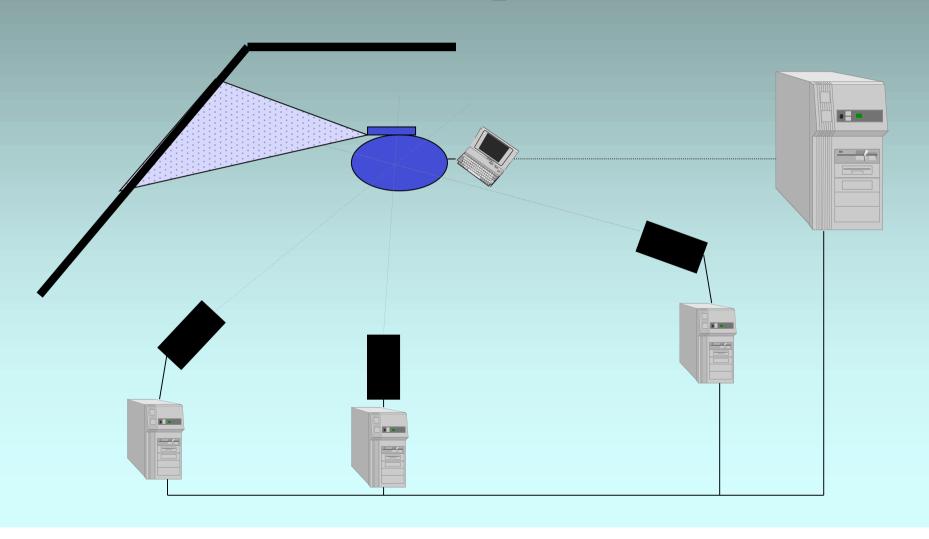


### Distributed Tracking for AR - Concepts -

- Several stationary sensors and displays in suitable locations
- Wearable mobile sensors and displays

 Non-proprietary communication protocols between mobile and stationary components

# Distributed Tracking for AR - Setup -

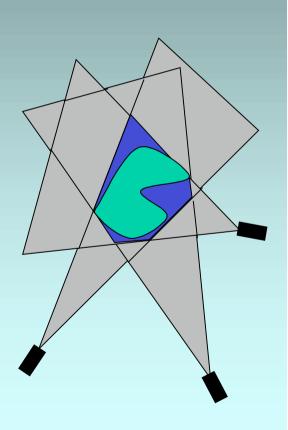


### Distributed Tracking

- Stationary (pre-calibrated) units: Track the mobile unit(s)
- Central unit: Triangulate data from several stationary units
- **Transmission** to mobile unit(s): user motion data, 3D features in field of view
- Mobile unit(s): precise tracking
- Feedback to stationary units

#### Distributed Occlusion Detection

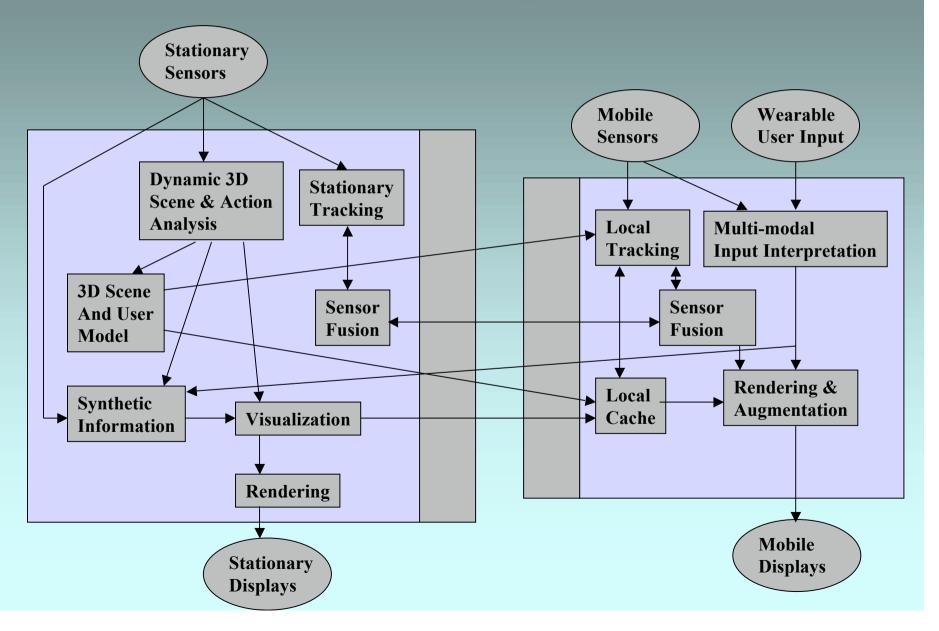
- Stationary units: Determine silhouettes of mobile objects (e.g. from difference images)
- Central unit: Compute convex hulls of mobile objects from several silhouettes
- Transmission: Convex hulls
- Mobile unit(s): Occlusion analysis



### Distributed Depth Recovery

- Stationary units: Compute depth maps (e.g. real-time stereo vision)
- Central unit: Combine depth maps into a 3D volumetric model
- Transmission: Volumetric Data
- Mobile unit(s): Occlusion Analysis, diminished reality, image-based rendering, telepresence, ...

### Distributed AR-ready Environment



#### Important Issues

- Shared networks: Quality of service
- Bottlenecks
- Mobile agents
- Load balancing
- Adaptation to: task, user, position, time, ...
- Security (access rights)
- Safety, user acceptance (gadget or information overload): NO OCCLUDED REALITY

### Appropriate User Interfaces

- Multi-media Output: which display for what kind of data?
- Multi-media Input: which interaction method in which situation? Speed of data analysis, complexity of the "communication language"
- Many possibilities to confuse the user!
- Sensor (concentration) overload? Motion sickness

### An AR Software Architecture: DWARF

Distributed Wearable Augmented Reality Framework

with
Martin Bauer
Bernd Brügge
Asa MacWilliams
Thomas Reicher
Christian Sandor
Martin Wagner

### Basic Design - Distributed Services

- Software services that can run on different hardware modules.
- Modules are connected by wired or wireless networks.
- Modules can be distributed on the body...
- ...or as external devices in intelligent environments.
- Services discover each other and dynamically cooperate to form a complete system.

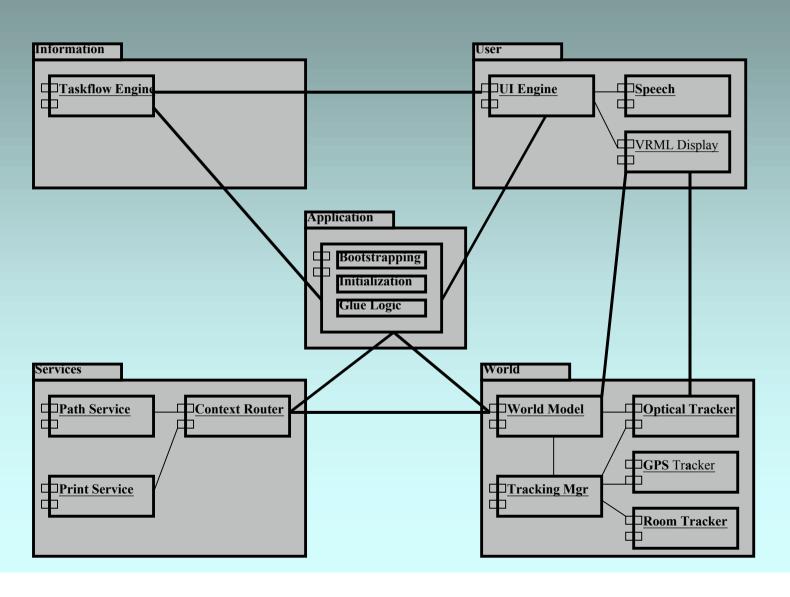
#### Main Elements

- Services providing general functionality
  - General enough to reuse, yet also efficient
- Architecture to fit the services together
  - Generalization of many different AR systems
- Middleware to let services communicate
  - Must allow fast yet flexible communication

#### Main Services

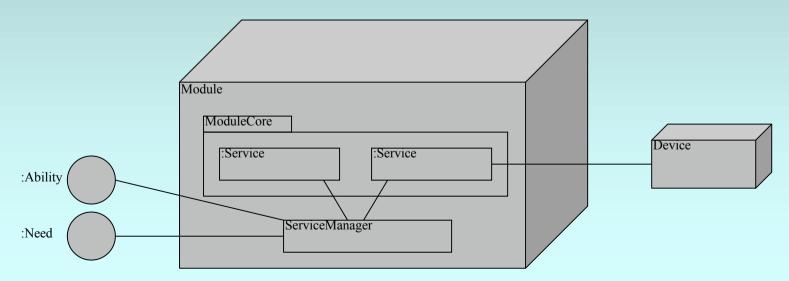
- First DWARF services cover the basic functionalities for AR applications
  - World model, optical tracker, GPS/compass tracker, tracking manager, user interface engine, VRML viewer, HTML viewer, voice recognition, taskflow engine, context router
- Implementation of services uses wellestablished and third-party technology

#### Generic Architecture



#### Middleware

- To find each other spontaneously and communicate with one another, the DWARF services use CORBA-based middleware.
- This is distributed as local Service Managers on each hardware node to provide fault tolerance.



### Middleware Challenges

- Middleware needs to be fast, yet flexible
  - Decomposition into communication and location subsystems
- Middleware should not have to be "in the middle"
  - Distibuted service managers
- Services that do not know each other have to cooperate
  - Service descriptions with needs and abilities

#### Results

- Nearly entire functionality is handled by the DWARF services.
  - Navigation sequence, campus geography, multi-modal I/O, printer location, outdoor tracking, indoor tracking, 3D rendering
- First application design is greatly simplified.
  - Model campus and route in markup languages
  - Bootstrapping, glue logic
- Application implemented in three weeks' time.
- Network latency remained below 8 ms.
- Has been used in many projects at TUM since 2000.