

Project Management and Software Development for Medical Applications - WS 15

# Visualizing the Volumetric Accuracy of Medical Tracking Solutions

December 17, 2015

#### **Intermediate Presentation**

Stefan Matl matl@in.tum.de

Supervisor: Benjamin Busam Project Partner: FRAMOS







#### **Outline**

- Project Outline
  - Motivation & Problem Statement
  - Requirements & Specifications
  - Scoping & Planning
- Software Design
  - Software Architecture & Design Patterns
- Progress
- Project Outlook
  - Tasks and Subtasks & Challenges



## **Project Outline**

#### Motivation



Different systems

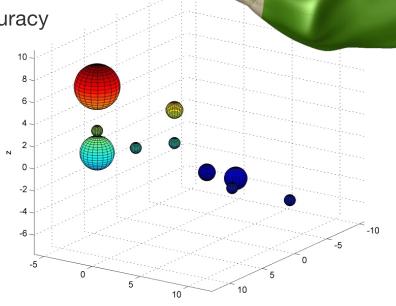
Spatial accuracy often unknown



Visualizing the volumetric accuracy

Interactive GUI





<sup>\*</sup> Figures of US probe and tracking setup kindly provided by FRAMOS GmbH



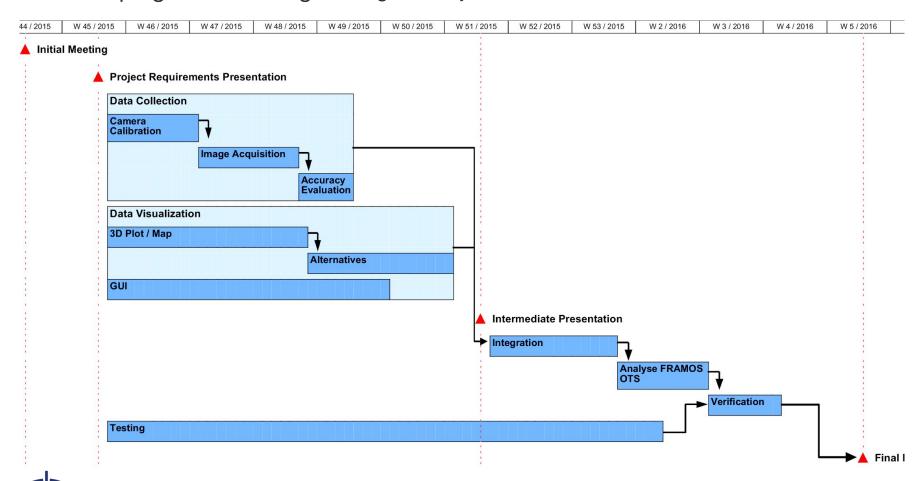
#### **Project Outline**

- Requirements & Specifications
  - Visualization
    - Differentiate tracking error and system accuracy
    - Additional reference points or medical devices
    - Different visualizations
  - GUI
    - Interactive
    - Real-time
  - Input
    - Pose & accuracy via TCP / IP
  - Output
    - Rendering
  - Environment
    - Windows, Visual Studio, C++, OpenGL, OpenIGTLink, GitLab

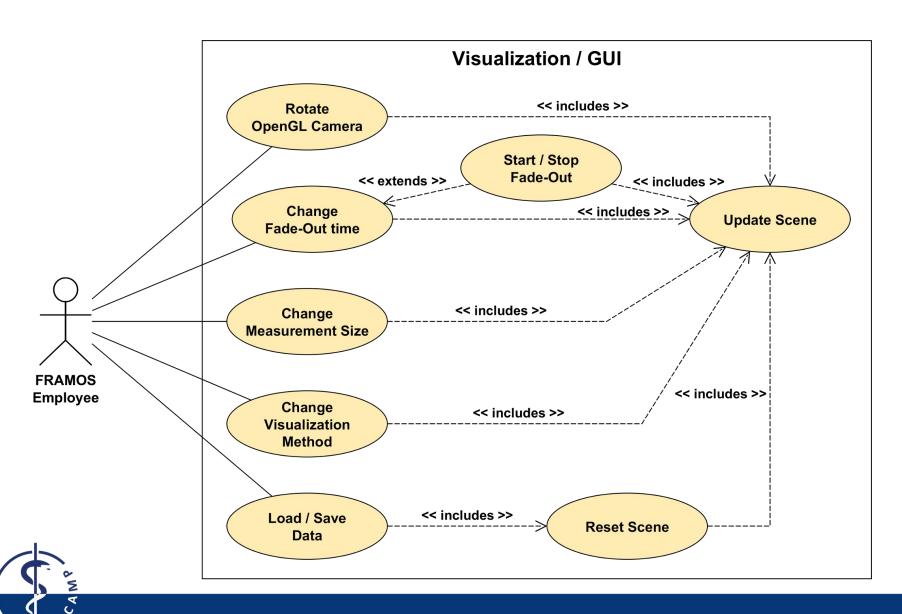


## **Project Outline**

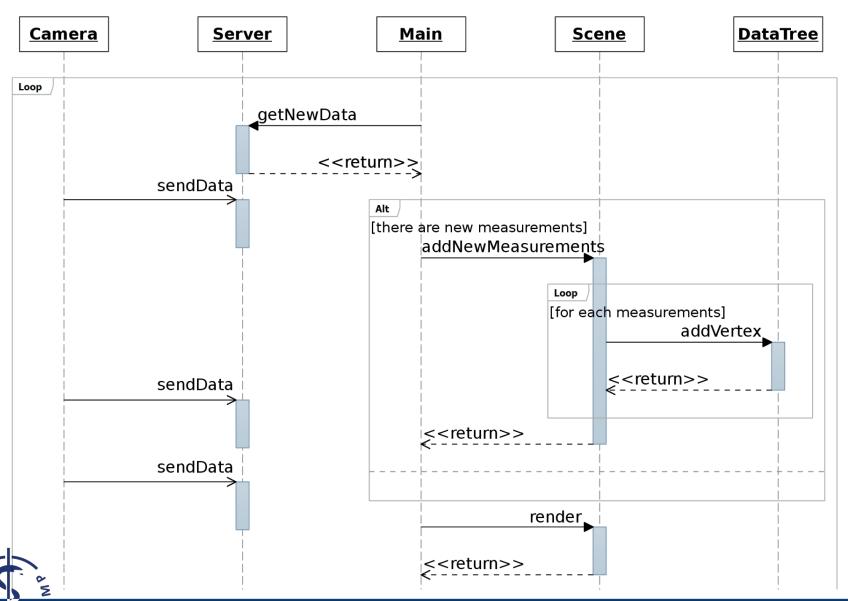
Scoping and Planning - Original Project Plan



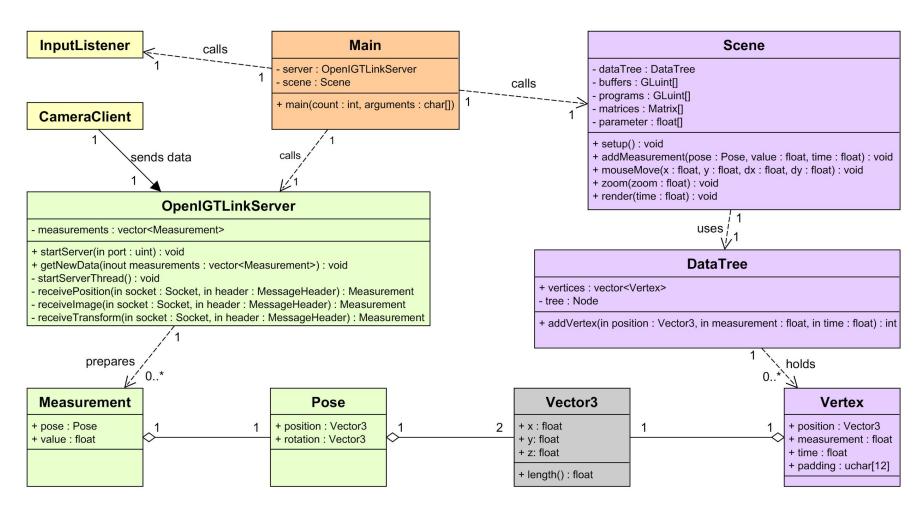
## Software Design UML Use Case Diagram



## Software Design UML Sequence Diagram



#### Software Design UML Class Diagram





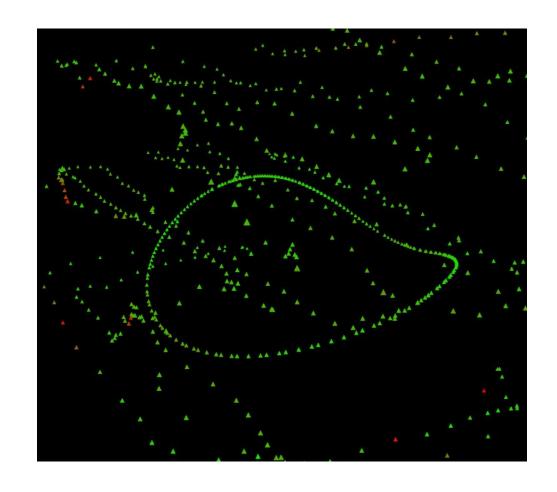
#### **Software Design**

- Strategies
  - GUI / rendering: bottom-up implementation
  - Server-Client: top-down
- Server-Client Communication
  - OpenIGTLink protocol, using specification for Position Message
  - Separate thread
- Design Patterns
  - Creational Patterns: RAII
  - Concurrency Patterns: Monitor Object (for server)



#### **Progress**


- Initial Approach
  - Show all positions
  - Use color for accuracy
- Drawback
  - Cluttered
  - Overloaded
  - Some structure
- Questions
  - How useful is old data?
  - What if paths cross?





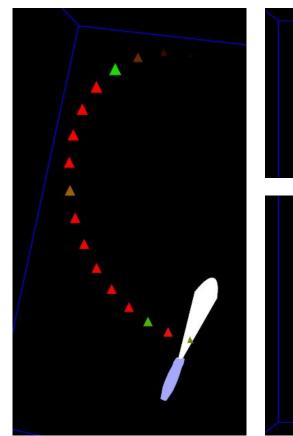
#### **Progress**

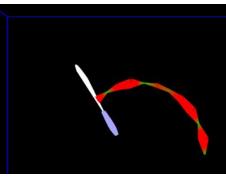
- Questions
  - How useful is old data?
    - Postprocessing
  - What if paths cross?
    - Show latest data
- Current Approach
  - Show *recent* positions
  - Use color for accuracy
  - Use size for accuracy
  - Show reference frame
  - Show additional devices
  - Let measurements fade out




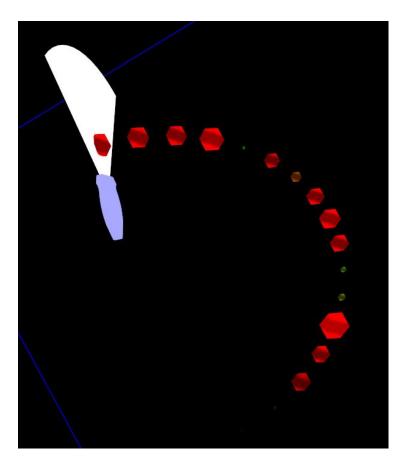


# **Progress**












# **Project Outlook**

- Completed Tasks and Subtasks
  - 5 different visualizations
  - Showing reference frame
  - Showing US probe mesh
  - Server implementation
  - OpenIGTLink integration
  - Customization of visualization
  - Connection with FRAMOS framework
    (directional communication via OpenIGTLink packages)
- Challenges so far
  - Integration of OpenIGTLink took > 7 h





# **Project Outlook**

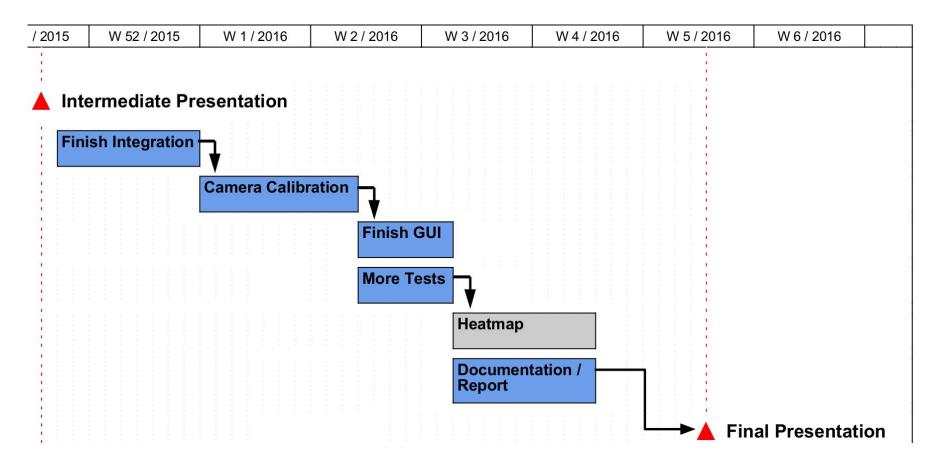
- Upcoming Tasks
  - Finish integration on client side (framework @ FRAMOS)
  - Camera calibration
    - risk: might be challenging
  - Finish GUI
  - More tests / evaluation
  - Heatmap for postprocessing (optional)
  - Documentation / report





## **Project Outlook**

Updated Project Plan





Questions

Comments

Ideas



